RAILROAD Track North Side West Main St. (East to West) 102 - 106

WEST Taft Ave.





Click Photo to view larger

102, 106 - West Main St. - The Huber Block Purchased from Sutton and Laskey by Dr. H. Huber.

102 - East Side: Elk Café, Charles Huber; Huber's Grocery, C. F. Huber; Huber's Grocery, Frank Kahle (son-in-law); A & P Grocery; Klaus Grocery; Stennett Antiques.

106 - West Side: Huber's Drug Store, Louis Huber; Gerding Drugs;

Langdon's Drugs; Western Auto.

Upstairs: Knights of St. John; K of C Lodge. Third Floor: K of C Ballroom

2019 - Green Zone (no buildings) both lots





Click Photos to view larger



Click Photo to view larger

116 West Main St. - East Side:

Joseph Maas Grocery; XC. A. Lockhart, Men's Furnishings; Lockhart & Hissong, Dept. Store; Hissong & Brown Dept. Store (Adv. Eggs, Butter and Chickens taken in trade, terms strictly cash) D. A. Frick, Lucky Clothing Store 1880; D. A. Frick & Sons; Frick's Store, George & Edward Frick; Frick's Store, Edward Frick & Sons; A. & P. Store; Leonard Gustwiller; Gustwiller Inc.

120 West Main St. - West Aide: Fipp Grocery or Market; J. F. Reed Grocery; Reed and Kline; Hamden Grocery and Bakery, Geo. Hamden, Iva Cummer, Isaiah Hamden; Hamden and Fisher, Isaiah and Robert Fisher; Robert Millager; Millager Drug Store, Wm. Tucker, Mgr.

2019 - Gustwiller's Inc. (116, 120)

The first two addresses of the Eagle Block Page 2 of 17




Click Photo to view larger

* 122 is the west end of the Eagle Block *

122 - West Main St. - Palace Drug Store, S. Shoup and Son's; Shoup Crystal Front Drug Store. Note: Mr. Shoup's grandfather was captured by Ottawa Indians, at age 4, he was held prisoner until he was 22 yrs. old.; Huber Drug Store; Kelly and Hauck Drugs; Allen Graham Druggist and Book Seller; Kirk Jewelry; Graham and Hackadorn Drugs; Pool Rooms: Hogan's; P. C. McClure; Wardens; Luttfring; Gamble Store, Clark James; Montgomery Ward Order Store, Sue Schmenk

2019 - Phantasm Designs



Click Photo to view larger


130 - West Main St – The James Olney Building. James Olney succeeded Cobb, Pierce and Squire 1856; Slauson and McCoy, New York Store; Geo. Barnes Meat Market; Groceries and Meats sold by Smith and Son; Fred Trame and Harold Hoffman; Groceries, Harry Rucklos; West Ohio Gas Co.

SECOND FLOOR: Dre. C. E. Beardsley; Day Pugh, Atty: Sentinel Publishing Co. Geo. Kinder; Der Demokrat, 1892-1914, H. F. Rauh; Dentists: McLaughlin, Wildon, Dorwood, Larkworthy.

THIRD FLOOR: I. O. O. F. Lodge

2019 - Ledgends Food & Spirits

North Side West Main St. (East to West) 134 Town Alley



Click Photo to view larger
Click Photo to view larger

134 North Side W. Main St. - Wooden building stood here. W. A. Kober; Harry Ingelright Cigar Store; Geo. Saloum Confectionary; Ellis Balish Confectionary; James Yaufman News Stand; Jiggs Compton News Stand.

2019 - Parking Space





Click Photo to view larger

Click Photo to view larger

Need an exterior Schwarz Bakery Photo

140 North Side W. Main St. - Mrs. Fritz Millinery (Hats trimmed 90 cents and up.); J. Cortright, Gun Smith; Husted Bakery; Schwarz Bakery, Eric and M. L. Schwarz.

Upstairs: Harry Ingelright Cigar Store; John Hornung Tin Shop; Blymyer and Heffner Electric Shop;


2019 - Parking Space



Click Photos to view larger

144 North Side W. Main St. - Martin's Harness Shop; Gils Knettles Sewing Machines and Gerding Harness Shop; Fox and Moore Gent's Furnishings; Moore and Moore Clothing; Banning and Acker-Tailors for Moore and Moore; Barber Shop; Edwin Kahle Electric Shop; Kahle Electric, John Kahle.

2019 - Vacant



Click Photos to view larger

150 - North Side W. Main St. - Jacob Lentzy, General Merchandise; Boehmer and Tupper Druggists; T. E. Smith; Kelly and Hauck Drug and Book Store, 1887; Fred Hauck, Hoctor and Blue Drugs; Hauck; Radabaugh and Otto - Charles Radabaugh, Opal and Jim Otto.

Upstairs: C. S. Arnold Photographer. 2019 - Vacant

154 North Side W. Main St. - Small Bldg. - Charles and Wilber Goodwin's Book Store; Kelly and Hauck Book Store; Matt Schomaeker, barber. 2019 - Vacant



Click Photo to view larger



Click Photo to view larger

158 & 162 - North Side W. Main St. - Building known as McCracken Block.


158 - D. D. Gayman; Hatch and Williams; Mrs. Bressler Millinery Shop (Adv. "The latest in dress goods and bonnets. I will have a city woman here next week to show latest style.); J. R. Thompson Music Store and Photograph Gallery; Gmeiner Shoes, Mrs. Ray Kistler; Singer Sewing Machines, Tony Rampe.

162 - T. H. Brockman Grocery; McCoy, Slauson and Bressler, New York Store (moved the from Olney Block) Managed for Bressler by D. A. Frick; Lochart Merchandise Market; Brown and Hissong Dry Goods; J. J. Rampe Store Co.; The Boston Store; The Charles Store; Thrift Way;

Upstairs: Farmers' Mutual Telephone Co.; A. A. Unverferth; Wm. O'Boyle Merchant Tailor; American Legion; Eagles; Knights of St. John.

2019 - 158 Schroeder Arts Center; 162 Cavern Club

North Side West Main St. (East to West) 158 - 162 Walnut St.





Click Photos to view larger

202 North Side W. Main St. -

Weber's Monument Works; W. B. Wellen's Cigar Mfg.

DuMont Hotel - (Jake DuMont erected building in 1893, at a cost of \$50,000), Jake DuMont, hotel & bar; Boehme, hotel & bar; Krugh, hotel only (Mom's Place, Bar only, leased by Mrs. "Pop" Giesken); L. A. Labadie, hotel & bar(changed name to Putnam House); Hoctor, hotel & bar; Bert Klausing, hotel & bar; Verhoff, hotel & bar; Davidson and Kimball, hotel & bar; Verhoff, hotel & bar; Jim Schnipke, hotel & bar (changed name to Schnipke Inn). At one time an ice cream parlor was also on west side.

Basement:

Barber shop. many barbers including Bill Krouse and Wilbur White.

Beauty shop: Bella Donna Beauty Salon; Ted's Beauty Shop.

2019 - Schnipke Inn





Click Photo to view larger
Click Photo to view larger

218 North Side W. Main St.- Residence - Dr. Hubert Huber; Bushe Family; Dr. I. A. Harold; Lee and Belle Slusser Radio Shop; Leo Bockrath Tavern; Westrick & Meyers Tavern; Conservation Dept., Mgr. Howard Langstaff and Foster Rothman; American Legion. 2019 - American Legion

Town Alley

North Side West Main St. (East to West) 226 - 234 Town Alley



Click Photo to view larger




Click Photo to view larger

226 North Side W. Main Sat. - The Beck Bldg. (As nearly as can be Determined)
Lentzy and Waggner Farm Machinery; Hamden Grocery and Steam Laundry;
Reed and Kline, groceries, glassware and wooden ware; Yontz and Knettle, Machinery;
John F. Cox and Co Gent's Furnishings; John Gallegher, Second Hand Furniture; L. A.
Labadie, Sinclair Station and Storage Garage (People who owned Cars kept them in storage garages)

Bars in Beck Building: Labadie's; Franklin Highway Grill; Leo Bockrath; Emm's Sandwich Shop; Evie's Bar; Kaufman's Bar

234 North Side west Main St. - Following firms used large one story Bldg., Edward and M. J. Burden; Albert Kahle Pure Oil; Edgar Burner; Parker Buick Sales; Storage bldg., burned out. 2019 - 226 - Tin Lizzy Bar; 234 - driveway and parking.







Click Photo to view larger Click Photo to view larger In the picture on the right, the car behind the bus is blocking the intersection, the bus was carrying German prisoners of war who did work details around the county. No record of what they were working on in Ottawa.

240 - North Side W. Main St. - Two story brick Bldg. and one-story frame livery Stable on this site. A livery stable kept horses and buggies for rent. They also fed, curried, and cared for horses driven to town by their owners. For this they charged a fee. Most hotels had a livery stable near by so traveling men who sold merchandise to stores could get from town to town. This stable advertised hacks for hire. A hack was a two or three seated carriage. A hack with a driver left for Gilboa at 2:30 pm. A hack also went to Kalida, Sheridan and Dupont.

Gottemeir and Kahle, Stable and Livery, 5 and 10 cents barn; Kratzer Livery stable, both razed. New brick bldg. housed Lentzy's General Merchandise Store;

J. F. Cox and Co. Men's Clothing and Furnishings; Fox Gent's Clothing;

Gosling Harness Store; T. P. Wren, Dayton Store - Boots and Shoes;

Gray & White Co. (Cream, Poultry and Eggs) Jerry Ruhe

248 - North Side W. Main St. - Sinclair Station, Quinn Bros.; Siefker Car Care; Arco Service Center, Gary Compton.

Mr. Fenton, a crippled gentleman operated a stand on this corner under a huge maple tree. His stand, about 6' by 6' with a drop-front, sold penny candies. Bringing Mr. Fenton, a jug of water from the city pump on the other corner meant payment in a penny candy.

2019 - Parking Area, Big daddy's Lounge

Elm St. (St. Rt. 65) North Side West Main St. (East to West) 304 - 340



Click Photo to view larger

304 - North Side W. Main St.- Original holding of John and David Cox. Corner lot Elm and Main - The Cox residence - razed about 1910. Ohio Electric Station and Warehouse here. Village Parking Lot.

314, 320 - North Side W. Main St.- The City Hotel - a two story frame bldg. - one story el shape running to east. Ottawa House hotel built by Lieurgus McAdow; Wheeler and Houlserj Wm. McDowell; Rogers, Warden, C. B. Van Cleve purchased bldg., turned it around, built apartments; Thomas McElroy; Nienberg Apartments.

332 - North Side W. Main St. - House built at Main St. sidewalk. Lewis Hensel town marshal; Alfred and Mildred Kuhlman. In 1835, further back on same lot, David Cox established first regular store. Cut a road through the Black Swamp to Perrysburg to purchase goods for store.

340 - North Side W. Main St.- Location of H. T. C. Hipkins General Merchandise Store; Hipkins and Nicewarner; Hipkins and Kline; Koons and Whip; Hipkins and Blizzard, Wagononers; all general merchandise stores. Location of "town Pump" here between sidewalk and street on corner of N. Perry and 340 W. Main St.

2019 - 304 - Parking. 314,320,332,340 - Huggins Auto Sales

Perry St.



Click Photo to view larger
Click Photo to view larger

402 - North Side W. Main St. - The Row Inn as described in "Putnam County Centennial History - 1873-1973" Michael Row purchased the first lot sold, No. 57, in July 1834. Here he built first hewed log house in Ottawa and occupied it as a house and tavern until 1877. In that year it was weather boarded.; Falke Monument Works; Moening and Wortkotter, Farm Machinery; Olds Agency, Byron Huggins, Ned Rader; Huggins Auto Parts DBA: The Shop, managed by Mary A. Imm and Ronald Huggins.; 1981 Huggins Auto parts bought by Mary A. Imm; 1999 Huggins Auto Parts Inc., comprised of The Shop, Huggins Auto Parts and Huggins Auto Sales, Tony and Tim Imm 2019 - Huggins Auto Parts Inc.

416 - North Side W. Main St. - Private home; 1996, Imm-Broidery Plus, Mary A. Imm; Imm-Broidery, Tony Imm

2019 - Vacant Property, storage.

426 North Main St. - Residence of D. I. Brown, Atty.,

Prosecuting Attorney, Member of State Legislature, Staunch Democrat. In 1856, as Chairman of Central Committee, called a mass meeting of all Democrats which dismissed all candidates from the ticket as refused to vote the whole Democratic ticket. Described himself as a democrat from principle, not for boodle.

2019 - Vacant Property

Sugar St. Page 15 of 17

North Side West Main St. (East to West) Corner of West Main St. & Sugar St.



Area where Beutler's Ball Field was located. Click Photo to view larger



Rivers edge and Beutler's Bottom - North Side Click Photo to view larger

It is unknown if the Cox Tile Yard was on the North or South side of Main St.

Address Unknown - Samuel Cox operated a tile yard near the State Rt. 224 Blanchard River bridge. It was estimated if all the tile used by Putnam Co. farmers to drain the Black swanp were end to end, it would encircle the earth nine times.

2019 - Vacant Land



Click Photo to view larger

834 - Across the State Rt. 224 Blanchard River bridge:

Gerding's Tannery;

Riverside Creamery - produced butter;

W. T. Leonard Co.;

Agner Auto Sales;

Douglas Enterprises, Fiber Glass Products;

2019 - Vacant Land

END North Side - West Main St.

Page 17 of 17